

211 | Kandleralm - Choralpe

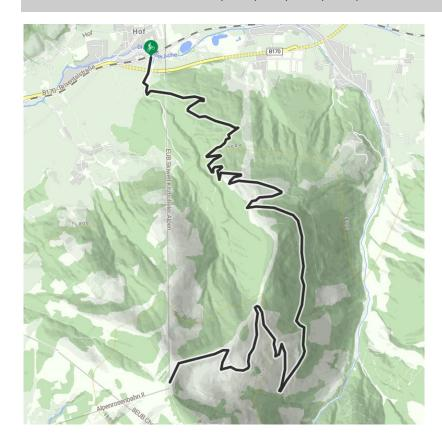
distance 9,0 km difficulty difficult

altitude meters uphill 1020 m

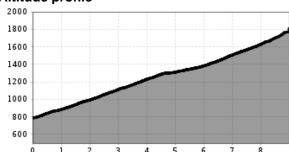
starting point: Brixen i.Th. - Hof

destination point: Choralpe

best season: MAY, JUN, JUL, AUG, SEP, OCT



Altitude profile



Description

From the district of Hof in Brixen i. Th., the trail leads steadily uphill for about 3 km to the Kandleralm mountain inn at 1,120 m (refreshments available). From here the route continues uphill for a short distance until it joins a long forest road with a slight incline. At the end of the forest road, you continue steadily uphill across the alpine pastures past the Hocheggalm and the Karalm. ATTENTION: This is where the last, very steep section of the route begins, which leads across the ski slope to the Choralpe mountain station at 1,806m.

downloads

GPX FILE INTERACTIVE MAP


20.05.2024




















20.05.2024 2/2